

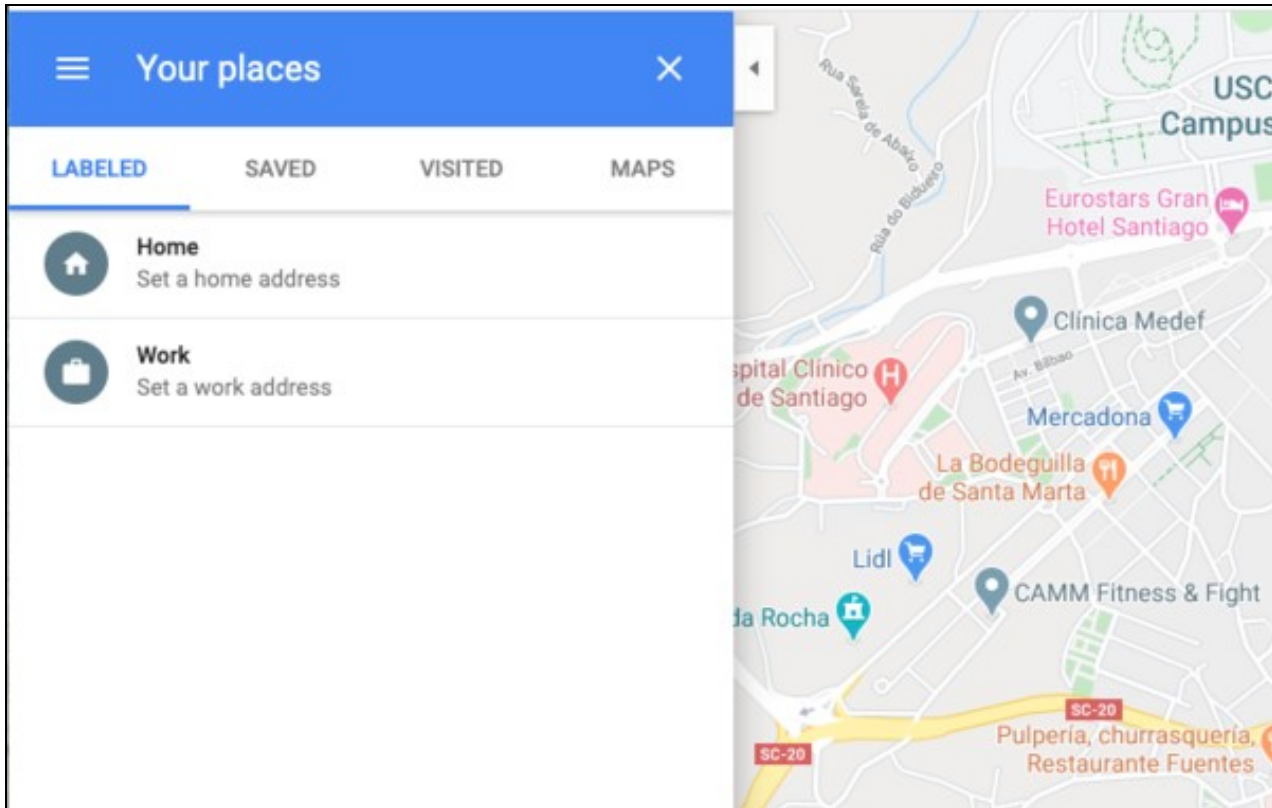
1 Do it yourself ... - 2019

Using Google Maps to create a customized map.

If you need help don't hesitate to *Ring the Bells*

1.1 Introduction

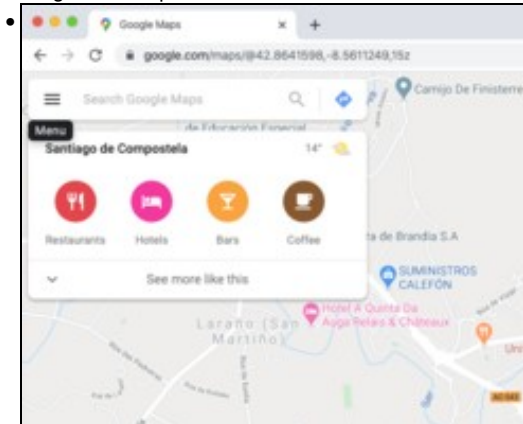
- ◆ When this link appears click on it:



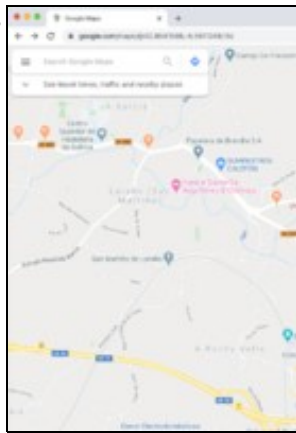
1.2 Create a customized map

- First:
 - ◆ Create a graphic organizer using Google Drawings
 - ◆ You can use these images as examples or create your own diagram

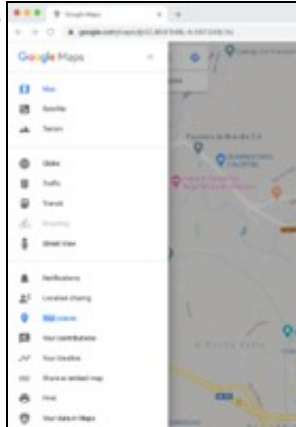
- Diagram examples



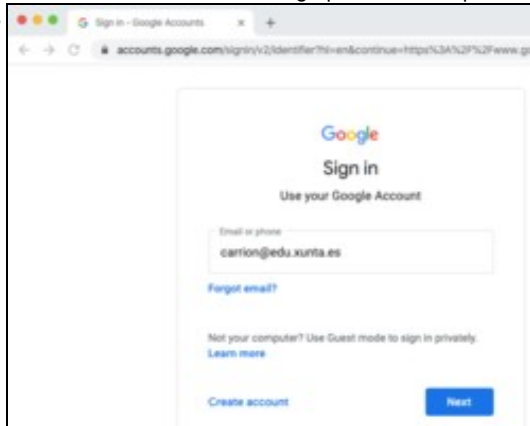
Team 1: Name document and graphic: Venn Diagram



Team 3: Name document and graphic: Cause / Effect



Team 5: Name document and graphic: Tree Graphic



Team 7: Name document and graphic: Concept Map